



WEST CAMPUS SOLAR PROJECT

SUBMISSION TO DC ZONING COMMISSION
OCTOBER 18, 2021
SUPPLEMENTAL MATERIALS ADDED
DECEMBER 17, 2021

MEETING DC'S RENEWABLE ENERGY CHALLENGE

A SOLAR ENERGY RESEARCH, LEARNING & PRODUCTION FACILITY

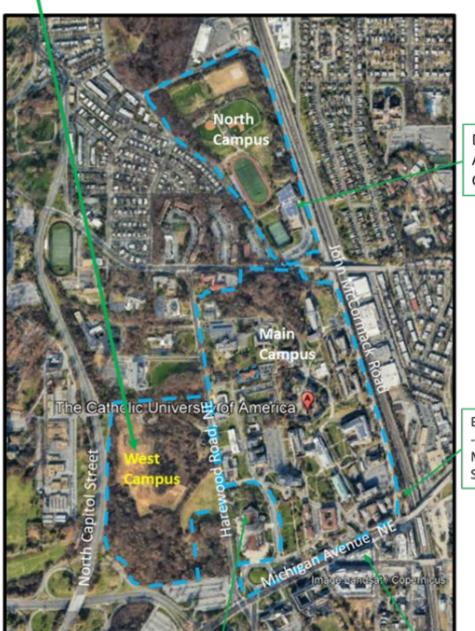
Unique public + private partnership to create the largest community solar array in the District of Columbia and greater DMV

- Supports achievement of the District's renewable energy goals
- Creates learning opportunities for Ward 5 high school and University students
- Increases the supply of renewable energy to the local utility grid

PROJECT LOCATION: CATHOLIC UNIVERSITY'S WEST CAMPUS

Location of Proposed Solar Project





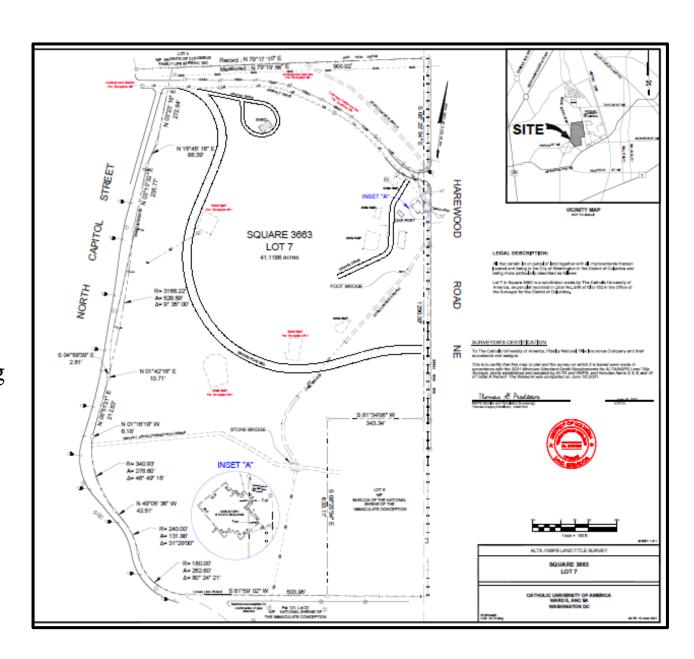
DuFour Athletic Center

Brookland -CUA Metro Station

West Campus: SQUARE 3663 LOT 7

Bordered by:

St. John Paul II
Shrine to the north;
Harewood Road
and Main Campus
on the east; Prayer
Garden and parking
lot for the Basilica
to the south; and
North Capitol
Street to the west



Basilica of the National Shrine of the Immaculate Conception

Monroe Street Market

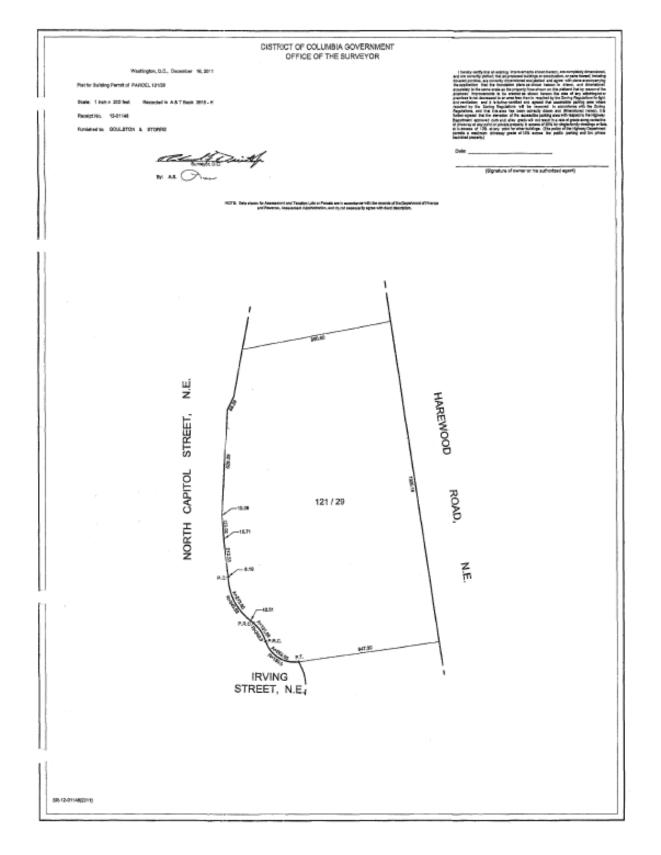


WEST CAMPUS SITE BACKGROUND AND HISTORY

April 2004: The University acquired approximately 46.3 acres from the Armed Forces Retirement Home (AFRH) that became known as the "West Campus." The site, surrounded by an existing iron fence, included existing utility easements along a private drive ("Scale Gate Road") and the northern property boundary.

June 2005: ZC No. 04-25 established R-5-A zoning (now called RA-1) on the previously unzoned (federal) property

July 2005: ZC No. 04-25A amended the University's 2002 Campus Master Plan to include the West Campus with minimal proposed uses (including a performance pavilion, running track, environmental research area, areas of spiritual repose, maintenance and storage facilities, and temporary housing units).

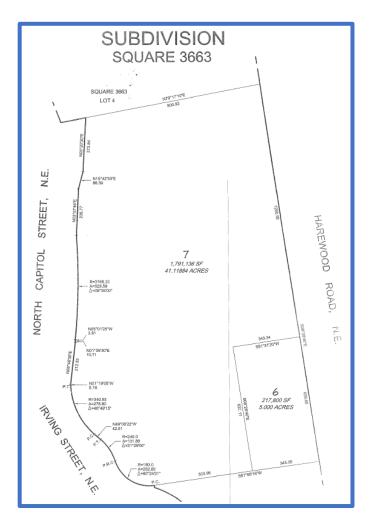




WEST CAMPUS SITE BACKGROUND AND HISTORY







May 2012: ZC No. 12-01 approved the University's 15-year Campus Master Plan (2012-2027); cited the pending sale of 5 acres in the southeast corner of West Campus to the Basilica; introduced a new vehicular approach to Main Campus through West Campus from North Capitol Street; allowed for temporary surface parking.

July 2012: The University sold 5 acres to the Basilica, subdividing Parcel 121/29 of Square 3663 into Lot 6 (5 acres) and Lot 7 (41.12 acres).

WEST CAMPUS SITE DESCRIPTION

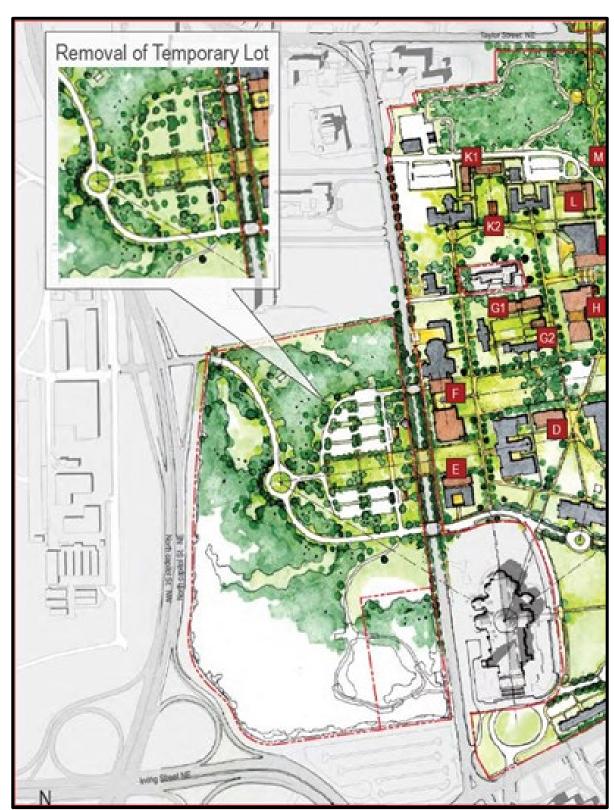


EXISTING CONDITIONS AND SITE CHARACTERISTICS:

- Remnant forest is a dominant characteristic of southwestern third of property
- Remaining portion is characterized by open space and second growth; open space was most recently used as a temporary soil stockpile area for the recently completed Energy Infrastructure project on Main Campus
- Site has evidence of some possible waters of the US and an intermittent stream
- Special and heritage trees have been inventoried
- A tree nursery staging area is located in the northwest corner
- Existing, small maintenance/storage facilities are located near private drive ("Scale Gate Road")
- An existing vacant gate house is located near the curb cut on Harewood Road just inside iron fence and gate
- Existing rough-graded road bed aligns with the 2012 Campus Master Plan future North Capitol Street approach drive
- Fully surrounded by institutional uses and no adjacent residences



WEST CAMPUS SOLAR PROJECT IN CONTEXT OF THE 2012 CAMPUS MASTER PLAN



2012 Campus Master Plan indicates an interim use of a portion of the West Campus as a parking area with a new access road to Campus from the west

- Existing gates to private drive ("Scale Gate Road") from North Capitol Street ramp and from Harewood Road provide access for the University, first responders, and utility easement access
- Parking area proposed in the Campus Master Plan has not been implemented
- Controlled access to the site is available for the University's use in support of educational mission and campus operations, including:
 - Tree nursery staging area in NW corner supporting the University's partnership with Casey Trees
 - Maintenance/storage facilities (mainly snow removal equipment and salt storage)
 - Sponsored educational, research, demonstration, and passive activities on a scheduled basis in appropriate areas of the property
- Interim uses are removed at the end of their intended function



EXISTING SOLAR PROGRAM AT CATHOLIC UNIVERSITY

Catholic University currently has 2,600 solar panels on 7 different flat-roofed buildings and the O'Boyle Parking Lot. At the time of its installation (2009-2010), it was one of the largest solar installations in the District of Columbia at 677 kW of installed capacity.

The program was established through a 20-year agreement signed in 2009 between the University and Washington Gas Energy Services.



Solar panels on roof of Gibbons Hall



Solar canopy at O'Boyle Parking Lot



Solar panels on roof of DuFour Athletic Facility



Green Campus Map

PANELS AND GREEN ROOF

Two-thirds of the roof of Aquinas Hall are covered with 103 kW of solar panels. The other one-third is a green roof that absorbs

2 COLUMBUS SCHOOL OF LAW LAWN

This area is the green roof of an under ground parking garage.

2 RAYMOND A. DUFOUR ATHLETIC CENTER SOLAR PANELS

A 318 kW solar array is on the roof of the Raymond A. DuFour Athletic Center. It produces enough energy to power 35 homes.

4 FLATHER HALL SOLAR PANELS

Hather's 35kW roottop array could power 4 homes a year.

GIBBONS HALL

SOLAR PANELS

On the roof of Gibbons Hall, one of the oldest buildings on campus is a 37kW array of solar panels. This array could power 3 homes a year.

FATHER O'CONNELL 6 HALL LEED BUILDING

Father O'Connell Hall is Leadership in Environmental and Energy Design (LEED) certified. In the renovation of this building, 95% of the existing structure was reused and 75% of demolition waste was diverted from the landfill. Low-flow plumbing finitures achieved a 30% indoor water, usreduction. On the northeast section of Father O'Connell Hall is a green roof.

GROUNDS AND MAINTENANCE SOLAR PANELS

This building's roof has a 9kW array.

8 PANGBORN HALL SOLAR PANELS

This I IkW rooftop array can power the equivalent of 1 home annually

9 COMMUNITY

As part of a student-led effort, the University opened its community garden in 2021. The garden features vegetables and flowers for pollinators, Students, faculty, and staff can

Division of Pacifities Planning and Management | 🖸 nastatnability@caa.edu | 🚳 @caassatatnability | 💟 @green_caa



EDWARD M. CROUGH CENTER FOR ARCHITECTURAL STUDIES LEED BUILDING

The Crough Center is notable as the first student-led LEED-certified building and as the first-ever LEED-certified architecture school. The building features many best practices such as efficient lighting and controls, rain gardens and cisterns, building management policies, occupant feedback and encouragement, and water-efficient

POPE LEO LANE RAIN GARDEN

Pope Leo Lane features traditional biore tention structures to mittigate stormwater runoff on campus. The sardens run along side Panghorn Hall and feature native and adaptive plants and flowers.

12 MALONEY HALL

Maloney Hall, the recently renovated home to the Busch School of Business is LEED Gold. Its features include but are not limited. to a rainwater collection system to supply the building: LED lighting to minimize electricity use, and, temperature, light, and occupancy sensors to adapt to internal and external changes thereby maintaining

13 OPUS HALL LEED BUILDING

The building is 11% more energy-efficient have access to view and/or adequate daylight. Water fixtures are 20% more efficient than standard indoor plumbing fixtures. The building achieved a 50% reduction in polable water used for landscaping

14 EDWARD J. PRYZBYLA UNIVERSITY CENTER COMPOSTING

Composting is available to the campus community at the Pryxbyla Center. The receptacles contain real-life displays that explain which items should be recycled. composted, or landfilled.

15 O'BOYLE HALL SOLAR PARKING LOT CANOPY

This parking lot has 714 solar panels that cover over 70 parking spaces. This parking lot installation also includes an electric

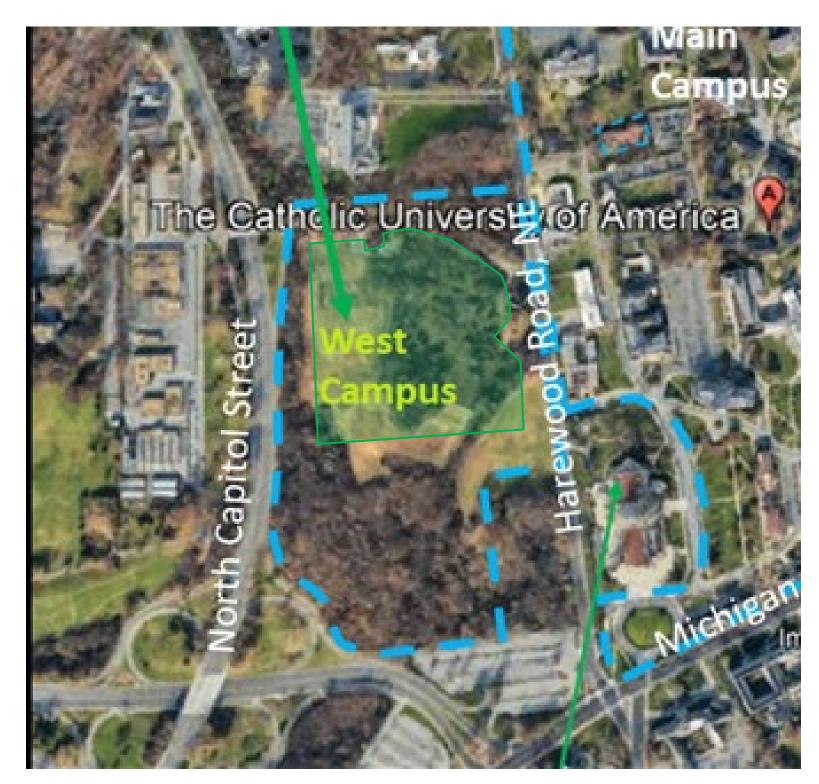




WEST CAMPUS SOLAR PROJECT APPROACH

A new interim use is proposed: West Campus Solar Project

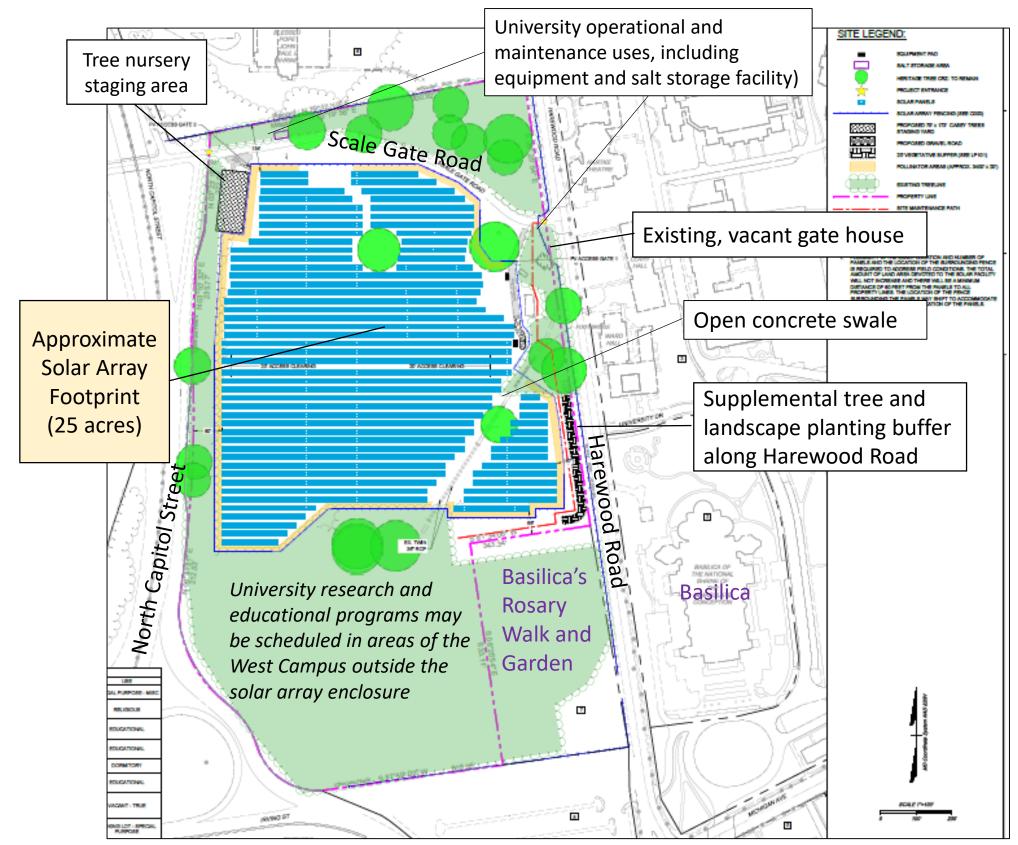
- The surface parking lot and paving of the new campus access road indicated in the 2012 Campus Master Plan will not be implemented at this time
- The new Solar Array will cover approximately 60% of West Campus and the expected service life of the facility is 15 to 25 years
- No new curb cuts are proposed; gates on both ends of private drive to remain
- Highest quality tree stands and remnant forest will be preserved
- Heritage trees will be protected
- Landscape buffer plantings will be installed along Harewood Road to enhance street level views
- West Campus Solar Array area will support scheduled demonstration and educational visits. The University will maintain remainder of property for other educational, study and operational uses.





WEST CAMPUS SITE DIAGRAM WITH SOLAR PROJECT OVERLAY

REVISED EXHIBIT 17 OF THE 2012 CAMPUS MASTER PLAN



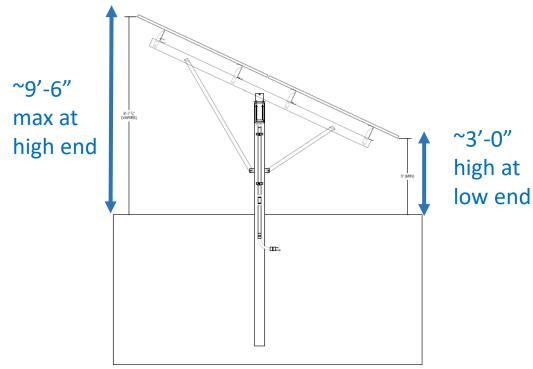



Diagram of ground-based, fixed tilt solar panel

Engineering underway for:

2 arrays of 3MW AC, each generating approximately 5,350,000 kWh/yr, for a combined capacity of 6 MW AC and a combined output exceeding 10,700,000 kWh/yr

Flexibility in the exact location and number of panels and the location of the surrounding fence is required to address field conditions. The total amount of land area devoted to the solar facility will not increase and there will be a minimum distance of 60 feet from the panels to all property lines. The location of the fence surrounding the panels may shift to accommodate any change in the final location of the panels.

WEST CAMPUS SOLAR PROJECT VISUALIZATION




Existing View looking south along Harewood Road



5-10 year visualization of landscape buffer and pollinator growth

Rendered Views looking south along Harewood Road



>10 year visualization of landscape buffer and pollinator growth



WEST CAMPUS SOLAR PROJECT VISUALIZATION



Existing View looking north along Harewood Road



5-10 year visualization of landscape buffer and pollinator growth

Rendered Views looking north along Harewood Road



>10 year visualization of landscape buffer and pollinator growth



WEST CAMPUS SOLAR PROJECT BENEFITS

ENVIRONMENTAL STEWARDSHIP AND SUSTAINABILITY BENEFITS:

- Contributes significantly toward DC's goals of 50% Clean Power by 2032 and Carbon Neutrality by 2050
 - Increases the amount of solar energy generated within the District
 - 7,087 metric tons of Green House Gas (GHG) emissions avoided (equivalent to 1,541 passenger vehicles/year or CO2 emissions from 797,437 gallons of gasoline consumed)
 - Reduces air pollution by reducing electricity generated from fossil fuels
- Contributes significantly toward the University's Sustainability Plan and the environmental stewardship promoted in Pope Francis's Encyclical *Laudato Si*'
- Puts into sustainable use a large, undeveloped land parcel without additional vehicles or vehicle trips
- Provides storm water management enhancement and protects Heritage Trees on the West Campus
- Offers potential for pollinator-friendly cultivation around and among the solar panels that provides food and shelter for beneficial insects, birds and other wildlife
- Maintains and enhances picturesque character and visual aesthetic of the West Campus with setbacks and landscape screening; maintains attractive views and viewshed corridors
- The proposed large ground-based array generates significantly more green power than would be possible with individual roof installations on the University's Main Campus, where flat roofscape configurations are scarce
- Commits to sustainable practices in site clearing and construction



WEST CAMPUS SOLAR PROJECT BENEFITS

NEIGHBORHOOD, COMMUNITY, AND DC BENEFITS

- Contributes to advancing DC to prominence in clean power production among US cities
- Supplies locally-generated, renewable energy to surrounding community and District consumers, households, small businesses, nonprofits
- Promotes local economic development through opportunities for new jobs in solar facility design, construction and energy management
- Provides opportunities for Ward 5 and other District of Columbia businesses, suppliers, and residents
- Photovoltaic technologies and solar developments are not known to pose any public health dangers
- Provides learning opportunities for local K-12 students, inspiring younger generations and instilling appreciation for sustainability and environmental stewardship. Examples:
 - Ward 5 school field trips to see and experience the solar facility
 - Invites students to envision a future for themselves working in STEM and clean power technology
 - Provides real-time, web-based energy production monitoring as a teaching tool
- Enhances partnerships with Ward 5 high schools, including scholarships opportunities at Catholic University
- Enhances research opportunities and sustainability curricula within many of the University's academic schools and departments, including Architecture, Engineering, STEM, Business, and Law

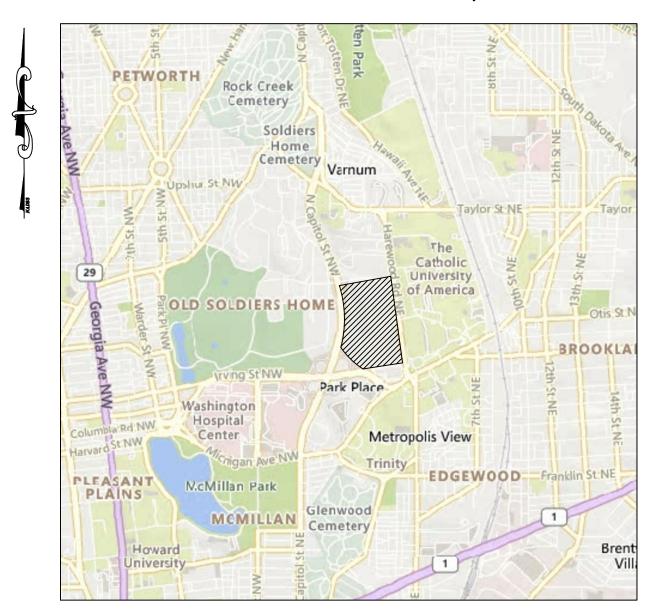


THE CATHOLIC UNIVERSITY OF AMERICA

WEST CAMPUS SOLAR PROJECT

HAREWOOD ROAD NE WASHINGTON DC

DECEMBER 17, 2021



VICINITY MAP SCALE: 1" = 2,000'

Sheet List Table

Sheet Title COVER SHEET
COVED SHEET
COVER SHEET
EXISTING CONDITIONS
SITE LAYOUT PLAN
SITE LAYOUT PLAN
SITE LAYOUT DETAILS
RENDERINGS
OVERALL LANDSCAPE PLAN
BUFFER LANDSCAPE PLAN AND LANDSCAPE NOTES AND DETAILS
BUFFER LANDSCAPE IMAGES

12/17/2021 S. STOCKTON T. LOWER

49574

C000

